**Revista peruana de biología 27(2)**: 205 - 214 (2020) doi: http://dx.doi.org/10.15381/rpb.v27i2.17876 ISSN-L 1561-0837; eISSN: 1727-9933 Universidad Nacional Mayor de San Marcos

### **TRABAJOS ORIGINALES**

| Presentado:       | 06/02/2019 |
|-------------------|------------|
| Aceptado:         | 29/04/2019 |
| Publicado online: | 25/05/2020 |
| Editor:           |            |

### Autores

Patricia Gutiérrez-Salazar <sup>1,3</sup> pgutierrez@ups.edu.ec https://orcid.org/0000-0002-4784-2956

Paul M. Ramsay\* <sup>2,3</sup> pramsay@plymouth.ac.uk https://orcid.org/0000-0001-7631-6480

### Correspondencia

### \*Corresponding author

1 Grupo de Investigación Ambiental para el Desarrollo Sustentable, Universidad Politécnica Salesiana, Av. Rumichaca y Morán Valverde S/N, Quito, Ecuador.

2 School of Biological and Marine Sciences, University of Plymouth, Plymouth, PL4 8AA, UK.

3 Escuela de Ciencias Biológicas, Pontificia Universidad Católica del Ecuador, Quito, Ecuador.

#### Citación

Gutiérrez-Salazar PM, Ramsay PM. 2020. Physiognomic responses of páramo tussock grass to time since fire in northern Ecuador. Revista peruana de biología 27(2): 205- 214 (Mayo 2020). doi: http://dx.doi.org/10.15381/rpb. v27i2.17876

# Respuestas fisionómicas de las macollas de gramínea del páramo posteriores a incendios en el norte del Ecuador

### Physiognomic responses of páramo tussock grass to time since fire in northern Ecuador

### Abstract

Ecologically-sound management plans for high-altitude grasslands of the Andes depend on an understanding the responses of plants to fire, especially the dominant tussock grasses. This study considers physiognomic responses of tussock grass in 13 sites in northern Ecuador with a known fire history, with time since fire 0.5–10 y, and a control site which had not been burned for at least 40 y. At each site, we assessed vegetation height, basal cover of the tussocks, and the ratio of dead:live leaves in tussocks. We also measured light at ground level. As recovery time increased, tussock cover and number decreased, while tussock height increased. Light levels fell sharply below the tussock canopies as recovery took place, and dead leaves accumulated quickly, reaching 60 – 70% by just two years after fire. The modification of physical tussock structure is likely to influence a much wider ecosystem response to fire, and determines directly the fuel load for future fires. Despite these clear changes in tussock characteristics, they were too variable to be used as a reliable bioindicator of time since fire. However, a better understanding of the responses of tussock grasses to fire and particularly its impact on other species should become the focus of further attention in future.

### Resumen

Los planes de manejo ecológicamente sólidos para los pastizales de gran altura en los Andes dependen del entendimiento de las respuestas de las plantas al fuego, en especial las respuestas de los pastos dominantes. Este estudio considera las respuestas fisionómicas de pastos en 13 sitios en el norte del Ecuador con un historial de incendios conocido, con tiempo entre 0.5 y 10 años después del incendio, más un sitio control donde al menos durante 40 años no se había producido incendio. En cada sitio, evaluamos la altura de la vegetación, la cobertura basal de las macollas y la proporción de hojas muertas:vivas en las macollas. También, medimos la luz a nivel del suelo. A medida que aumentó el tiempo de recuperación, la cobertura y el número de macollas disminuyeron, mientras que la altura de las macollas aumentó. Los niveles de luz cayeron fuertemente debajo de las copas de las macollas durante la recuperación, y las hojas muertas se acumularon rápidamente, alcanzando 60 – 70% solo dos años después del incendio. Es probable que las modificaciones en la estructura física de las macollas influyen en una respuesta mucho más amplia del ecosistema al fuego, y determinen directamente la carga de combustible para futuros incendios. A pesar de que se observaron cambios claros en las características de las macollas, estas eran demasiado variables para ser consideradas como un bioindicador confiable del tiempo transcurrido después del incendio. Sin embargo, una mejor comprensión de las respuestas de las macollas al fuego y, en particular, el impacto de esas respuestas en otras especies debería ser el enfoque de mayor atención en el futuro.

### **Palabras claves:**

quema; incendios, hierbas; pasto; indicador de incendios; altura de vegetación; régimen de luz

#### Keywords:

burning; bunch grass; fire indicator; vegetation height; light regime.

Journal home page: http://revistasinvestigacion.unmsm.edu.pe/index.php/rpb/index

© Los autores. Este artículo es publicado por la Revista Peruana de Biología de la Facultad de Ciencias Biológicas, Universidad Nacional Mayor de San Marcos. Este es un artículo de acceso abierto, distribuido bajo los términos de la Licencia Creative Commons Atribución-NoComercial-CompartirIgual 4.0 Internacional.(http://creativecommons.org/licenses/by-nc-sa/4.0/), que permite el uso no comercial, distribución y reproducción en cualquier medio, siempre que la obra original sea debidamente citada. Para uso comercial póngase en contacto con:revistaperuana. biologia@unmsm.edu.pe.

# Introduction

Ecologically-sound management plans for the grass páramos of the northern Andes depend on an understanding the responses of vegetation to fire (Bremer et al. 2019, Keating 2007). Tussock grasses dominate these ecosystems and have been directly linked to fire behaviour, since they provide the majority of fuel (Ramsay & Oxley 1996), and drive the responses of other plant species in post-fire vegetation dynamics (Laegaard 1992). It has even been suggested that changes in tussock grass physiognomy might provide biological indicators of time since last fire in these landscapes (Zomer & Ramsay 2018). Thus, the physiognomic responses of tussock grasses to fire and post-fire recovery processes could provide a useful tool for the understanding and management of grass páramo ecosystems. Grass páramos extend along the Andes from Venezuela to the north of Peru, generally above 3000 m in altitude (Hofstede et al. 2014). They are characterised by their high biodiversity and endemism (Luteyn 1999, Rangel Ch 2000) and provide various ecosystem services, such as water provision, climate regulation, and carbon storage in the soil (Cleef 2008). Furthermore, the páramos are culturally important to Andean people and extensive livestock grazing in these grasslands represents an important economic resource (Hofstede et al. 2003).

Grass páramos are burned periodically (Hofstede 1995, Horn & Kappelle 2009). Fires are mainly caused by people, but might also occasionally start naturally (Horn & Kappelle 2009, Keating 2007, White 2013). Although fires happened at the early Holocene, before people arrived in the Andes (Di Pasquale et al. 2008), these natural fire regimes changed once people had arrived (Buytaert et al. 2006, Villota et al. 2014). Nowadays, fires are set by farmers to encourage new green shoots for their livestock and as part of the process of converting the grassland into cultivation (Cleef 2008, Mena et al. 2001, Premauer & Vargas Ríos 2004). The dominant tussocks of the páramo burn easily since they are mostly composed of dead leaves which form a flammable fuel (Ramsay & Oxley 1996). For these reasons, grass páramos are considered a fire-dependent ecosystems (Horn & Kappelle 2009). This indicates that some species in these landscapes depend on fires to reproduce and grow, and changes to usual range of fire regimes would be expected to result in different community structures. Post-fire increases in light and space promote the recruitment of new individual plants of some species (Laegaard 1992, Ramsay 1999, Ramsay & Oxley 1996). Competitive exclusion by tussock grasses has been proposed for a range of páramo species, such as Espeletia giant stem rosette plants (Laegaard 1992), Puya giant basal rosette plants (Garcia-Meneses & Ramsay 2014), and several herbs and prostrate shrubs (Laegaard 1992, Ramsay 1999, Ramsay & Oxley 1996). Community structure changes after burning (Ramsay & Oxley 1996, Sklenář & Ramsay 2001) and local fire regimes play an important role in determining plant communities in the páramo (Ramsay 2014). It has also been shown to affect the genetic diversity of *Puya hamata* plants and seeds (Rivadeneira et al. 2020).

Thus, fire is an agent of change which modifies ecological processes in the páramo (Horn & Kappelle 2009). It affects vegetation height and density, which in turn affects soil exposure to sunlight, rain and wind, and potentially increases soil erosion (Camargo-García et al. 2012). It might also increase run-off, changing local hydrological cycles (Poulenard et al. 2001), with the consequent loss of organic material and nutrients (Vargas Ríos et al. 2002). After fire, páramo vegetation begins a successional recovery cycle (Vargas-Ríos 1997), driven by the interaction of species with different reproductive strategies, plant growth forms, and edaphoclimatic factors (Bedoya Zuluaga 2014, Ramsay 2001b).

Since the ecological effects of fire are complex, it is important to know the local fire history and fire regime of an ecosystem (Bowman et al. 2011, Ramsay 2014). However, it is difficult to determine the characteristics of a fire regime (such as frequency, intensity, severity, regularity, extent). Some of these characteristics depend on historical contingency, such as the weather conditions during the fire event, the amount of fuel which built up between fires, and human intervention (Horn & Kappelle 2009, Ramsay 1999). Building up an adequate picture of fire regimes in páramo ecosystems is difficult because of the time and resources needed to carry out such investigations in mountain environments (Garcia-Meneses & Ramsay 2014). In areas with a high proportion of cloudfree days, satellite imagery can provide a means to estimate extent and severity of páramo fires (Borrelli et al. 2015), but good quality remote sensing is unreliable in many páramo regions. Nevertheless, with páramo regions showing relatively rapid climate change attempts are being made to control and monitor fires, especially in protected areas (Armenteras et al. 2020).

Tussock grasses are dominant in most páramos (Hofstede et al. 2003). They are keystone species and ecosystem engineers, because the microclimate they provide influences greatly patterns of biodiversity in these highaltitude ecosystems. Tussock grasses survive fires because their buds are protected within the tussock bases, though fragmentation of tussock bases often occurs (Laegaard 1992, Ramsay & Oxley 1996, Rodríguez-Beltrán & Vargas-Ríos 2002). After fire, new green shoots appear, but gradually the tussocks accumulate dead leaves as the vegetation canopy becomes taller and denser (Laegaard 1992). In turn, changes to the physical size and structure of these dominant plants is likely to be a key driver in determining successional patterns in other species, as well as performing important soil engineering functions (Fernandez Monteiro et al. 2011). Although the general patterns of survival and recovery in páramos tussock grasses have been described (for example, Laegaard 1992), there have been no detailed quantitative studies of these plants' physiognomy in relation to time since fire.

This study assesses the changes in tussock grass physiognomy (tussock cover, tussock basal area, tussock number, tussock height, and the proportion of dead leaves) in relation to time since fire. Alongside these measurements, we also evaluated fine-scale light conditions at the soil surface. With these data, we consider the importance of tussocks in determining post-fire recovery of páramo vegetation. We also discuss the potential of tussock grasses as indicators of time since fire in the páramos.

# Material and methods

**Study Areas.-** This study was carried out in northern Ecuador, in the tussock- and *Espeletia*-dominated páramos of the Reserva Ecológica "El Ángel" (plus its buffer zone) and the Reserva Biológica La Bretaña (Table 1).

These areas provided sites of known time since fire. For El Ángel, Valdospinos Navas (2008) identified a range of sites that had been burned since 2000 to that date, and subsequent fires have been registered locally by Ministry of Environment rangers (Bustos Insuasti 2008). The terrain made access difficult to many of the recorded fires in the centre of the park and far from roads, so we selected 14 of the more accessible burned areas, and surveyed them in March–May 2015. For La Bretaña, we used páramo fire records of the fire brigade at San Pedro de Huaca, Carchi. The study areas were burned across a range of dates, from 2000 – 2014, giving us a range of times since fire of 0.5 - 10 y at the time of survey. We also surveyed an area which had not been burned for at least 40 y, as a form of unburned control.

These survey areas ranged in elevation from approximately 3500 – 3750 m (Table 1). Grazing by cows and llamas did occur, and although livestock density was generally low, animals did tend to concentrate grazing activity in areas less than 2 y after fire.

The vegetation in these areas was typical of páramos in northern Ecuador and southern Colombia, dominated by *Calamagrostis intermedia* (J. Presl) Steud. tussock grasses and *Espeletia pycnophylla* Cuatrec. giant stem rosettes. Other tussocks are present in smaller numbers: grasses of the genera *Agrostis, Bromus, Calamagrostis, Cortaderia, Festuca*; and the sedges *Rhynchospora ruizana* Boeck. and *Uncinia phleoides* (Cav.) Pers.

The data presented here reflect the response of the *Calamagrostis* species. In general, most *Espeletia* plants survive fires, but lose some of their marcescent leaves on the stem, which are not replaced (Zomer & Ramsay 2018). Thus, the effect of fires on *Espeletia* plants is to open up space and light levels nearer the ground. Although new *Espeletia* plants can germinate and occupy the new space, this process is impeded by the growth of tussock grasses (Laegaard 1992). In addition, Espeletia plants tend to burn as "independent" fire plants; the fire is mostly propagated by the tussock grasses. Thus, the tussock grasses' response to fire and post-fire development is more important to understanding the community dynamics of páramos where both species are codominant. South of northern Ecuador, Espeletia is absent from the grass páramos and tussocks alone dominate (Hofstede et al. 2003).

**Field measurements.-** In each fire site, we established a 50 x 2 m plot, divided into  $100 \times 1 \text{ m}^2$  quadrats. The presence or absence of tussock grasses in each quadrat was recorded. Vegetation height was measured in each 1 m<sup>2</sup> quadrat using the drop-disc technique (Stewart et al. 2001), with a 20 cm diameter disc, 190 g in weight, allowed to fall to rest on top of grass tussocks (or other vegetation if no tussocks were present, but excluding *Espeletia* plants).

In five locations within the plot, located at 5 m, 15 m, 25 m, 35 m y 45 m on its longest axis, detailed drawings of the tussock bases within a 1 m<sup>2</sup> area were made at a scale of 1:10 and with a precision of  $\pm$  5 cm. In these same locations, representative leaf material from the tussocks was cut and arranged with leaves in parallel on a flat surface. A matt black plastic sheet with a 19 x 10 cm window was placed over the leaf material and secured flat. A high-resolution (12.1 MP) photograph of the leaf material exposed by the window was taken from approximately 1 m distance for later analysis. This was used later to estimate the proportions of live and dead leaves within the tussock.

| Locality        | Year of fire | Number of plots | UTM coordinates   | Altitude (m) | Tussock grass frequency (% |
|-----------------|--------------|-----------------|-------------------|--------------|----------------------------|
|                 | 2012         |                 | 18N 0199488 63999 | 3635         | 100                        |
|                 | 2012         | 2               | 18N 0199678 64005 | 3672         | 99                         |
|                 | 2013         | 1               | 18 N 200215 64146 | 3739         | 99                         |
| La Bretaña<br>- | Control      | 1               | 18N 0181155 75136 | 3634         | 79                         |
|                 | 2005         |                 | 18N 0179698 75440 | 3824         | 100                        |
|                 |              | 2               | 18N 0180704 74293 | 3677         | 100                        |
|                 | 2006         |                 | 18N 0179551 74412 | 3661         | 100                        |
|                 |              | 2               | 18N 0177677 86315 | 3563         | 100                        |
| El Ángel -      |              |                 | 18N 0180419 74753 | 3703         | 100                        |
|                 | 2007         | 4               | 18N 0180013 75077 | 3739         | 99                         |
|                 |              | 4               | 18N 0179390 74294 | 3680         | 99                         |
|                 |              |                 | 18N 0177694 86544 | 3639         | 100                        |
|                 | 2008         | 1               | 17N 0833711 77915 | 3530         | 100                        |
|                 | 2009         | 1               | 18N 0180570 75020 | 3688         | 100                        |
|                 | 2014         | 1               | 18N 0179907 71490 | 3493         | 100                        |

**Table 1.** Location and basic characteristics of 15 paramo grassland plots in northern Ecuador. Tussock grass frequency indicates the number of 1 m<sup>2</sup> quadrats (of 100) which included tussock grass. The control plot had not been burned since at least 1975.

Light at ground level was determined by measuring the percentage of incident photosynthetically active radiation (PAR) using a SunScan Canopy Analysis System with BF2 Beam Fraction Sensor (Delta-T Devices Ltd, Cambridge, UK). The sunscan probe was held at ground level underneath the vegetation at 1 m intervals along the length of the plot (50 in total). Each reading consisted of 64 light measurements of the percentage of total light (above the canopy) reaching the sensors on the ground. The mean percentage of the light above the canopy which reached ground level was identified for each set of SunScan readings.

Subsequent analysis was based on these mean values (n=50 for each plot).

**Image and data analysis.-** Drawings of tussock bases within 1 m<sup>2</sup> areas were scanned and the number of tussocks, the area of each tussock, and the total area of tussocks within each 1 m<sup>2</sup> was derived from these images using ImageJ (Schneider et al. 2012). Tussock basal area and crown area have been shown as useful predictors of above-ground biomass in tropical alpine tussock grasslands (Oliveras et al. 2014).

We also used ImageJ to extract percentages of live, green leaves (settings: hue 40 – 90, saturation 0 – 255 and brightness 60 – 255) and dead, straw-coloured leaves (settings: hue 5 – 40, saturation 0 – 255 and brightness 60 – 255) from the dark background in our field photographs of tussock leaf samples.

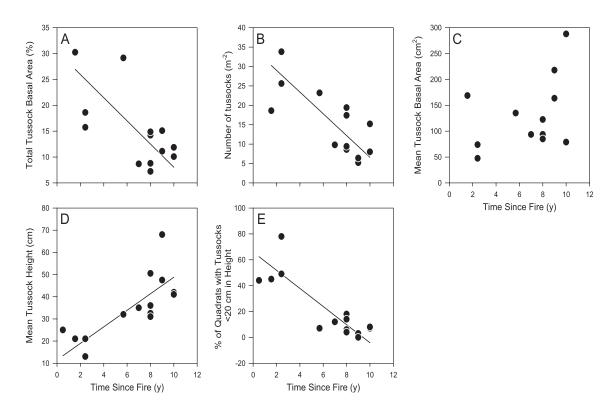
Statistical analyses were performed with R (R Core Team 2018). Linear regressions were performed using a two-tailed test with reduced major axis (RMA or Model II) regression in R using the package "lmodel2" (Legendre 2018). For dead leaf accumulation with time since fire, an exponential rise to maximum curve was fitted.

## Results

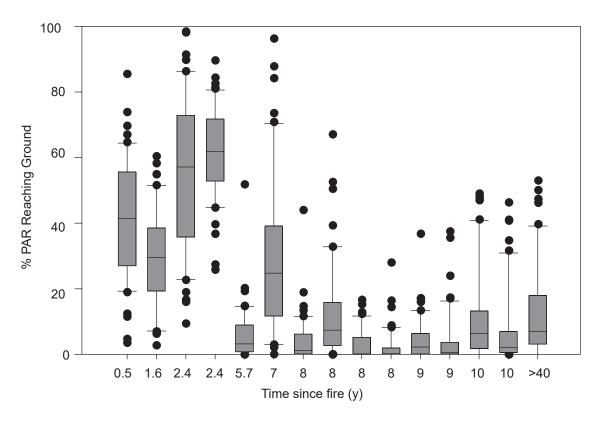
Total basal area of tussocks reduced with time since fire (RMA regression,  $R^2$ =0.432 p=0.015; Fig. 1A), as did tussock number ( $R^2$ =0.562 p=0.002; Fig. 1B). Mean individual tussock basal area did not show a trend with time since fire ( $R^2$ =0.127 p=0.233; Fig. 1C). The mean height of tussocks increased with time since fire ( $R^2$ =0.568 p=0.002; Fig. 1D), while the mean cover by tussocks <20 cm tall fell ( $R^2$ =0.725 p<0.001; Fig. 1E). For each variable, the means differed for sites of similar time since fire.

For most sites within the first seven years after fire, the median amount of light reaching the ground below the vegetation canopy varied on average between 25 and 60%, though the variance within plots was high (Fig. 2).

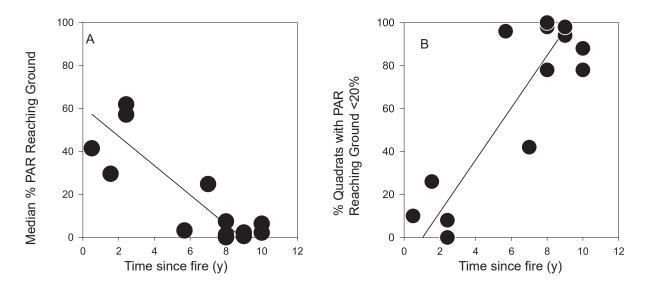
For sites older than seven years after fire, these light levels were consistently low (mostly <5%) and varied much less. The mean light levels reaching the ground showed a decline with time since fire ( $R^2$ =0.709, p<0.001; Fig. 3A). This is reflected in a sharp increase in the number of quadrats with < 20% of above-canopy light levels reaching the ground ( $R^2$ =0.745, p<0.001; Fig. 3B).



**Figure. 1.** Relationship between time since fire and tussock grass variables **A.** Total basal cover of tussock grass (line equation, y = -2.24x + 30.43). **B.** The number of grass tussocks per m<sup>2</sup> (y = -2.80x + 34.61). **C.** Mean tussock basal area (y = 15.75x + 19.35). **D.** Median height of tussocks (y = 3.73x + 11.51). **E.** Proportion of 100 quadrats with tussock height <20 cm (y = -7.00x + 65.87). Figs A–C do not include the plot burned 0.5 years before the survey, because tussocks had not clearly formed so soon after the fire.

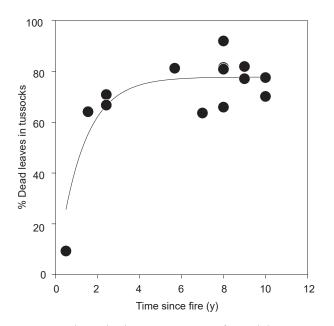


**Figure. 2.** Median proportion of PAR reaching the ground below the vegetation canopy in 15 paramo grassland plots in northern Ecuador, including one plot not burned for at least 40 years. At intervals of 1 m along each 50 m plot, 64 simultaneous PAR readings were taken and the mean calculated. The median (horizontal line), 25% and 75% quartiles (boxes), 10% and 90% quartiles (error bars), and outliers (circles) are shown for these 50 means from each plot.



**Figure. 3.** Relationship between time since fire and the proportion of PAR reaching the ground below the vegetation canopy in 14 paramo grassland plots in northern Ecuador. **A.** Median of 50 means from each plot (line equation, y = 60.74-6.84x). **B.** Proportion of quadrats with <20% PAR reaching the ground (y = 12.16x - 12.51).

The number of dead leaves in tussocks was lowest during the first year (about 10%) but the proportion of dead leaves increased rapidly to around 60 – 70% by two years after fire, and consistently 60 – 80% afterwards ( $R^2$ =0.792 p<0.001; Fig. 4).



**Figure. 4.** Relationship between time since fire and the proportion of dead leaves within tussocks in 14 paramo grassland plots in northern Ecuador (exponential curve:  $y = 77.8 (1 - e^{-0.8x})$ ,  $R^2 = 0.792$ , p<0.0001).

## Discussion

Tussock grasses often survive fires, since their buds are protected from lethal fire temperatures within the tussock bases (Laegaard 1992, Ramsay & Oxley 1996). Fire mortality has been reported, but it is patchy at a fine scale, resulting in the fragmentation of the original tussocks and a smaller basal area (Laegaard 1992, Suárez & Medina 2001). During the first 1 – 2 y after a fire, páramo tussocks rapidly increase in numbers and basal area, in a tussock-building phase (Laegaard 1992), driven by the expansion of surviving tussock fragments in the absence of competition and the appearance of new seedlings in open areas (Ramsay 2001a, Ramsay & Oxley 1996, Vargas-Ríos 1997). Despite this overall increase in tussock number and cover, leaf mortality is high during this early phase, suggesting a rapid turnover of short-lived leaves (Ramsay 2001a, Ramsay & Oxley 1996). Unfortunately, our study did not have sufficient resolution of registered fire sites within 1 – 2 y after a fire to describe adequately this tussock- building phase.

Our study showed clear reductions in both the number of tussocks and basal area in relation to time since fire. These results are consistent with a competitive phase in post-fire tussock succession, which starts 1 - 2 y after the fire (Ramsay 1999, Ramsay 2001a, Smith & Young 1987, Velásquez-Romo 2000). Between approximately 2 to 10 y after fire, our study recorded an approximate halving of both basal area and the number of tussocks per unit area. A study of tussock grass responses to time since fire in an Australian grassland found that tussocks senesced by 11 y after fire, and subsequent fires did not immediately return the tussocks to a more vigorous state, leading the authors to conclude that  $\leq 5$  y fire intervals were necessary to maintain tussock dominance (Morgan & Lunt 1999). While our study did not indicate a canopy "collapse", Zomer and Ramsay (2020b) concluded that the dense tussock canopy might open up in a later succession phase.

It is interesting to note that individual tussock basal area was unrelated to time since fire. This shows that tussocks of all sizes were lost during succession, rather than smaller (or larger) tussocks suffering higher than average mortality. It seems that tussock plants germinating from seed and surviving through the tussockbuilding phase have similar probabilities of establishing dominance in the competitive phase as older, larger tussocks weakened by the fire. Thus fires might provide a mechanism for new tussock plants to germinate and establish in an otherwise highly competitive community -a potential answer to the problem of tussock grass regeneration posed many years ago by Grubb (1977). Similar benefits to seedlings of other species have also been reported after páramo fires (Keating 2007, Ramsay 1999, Ramsay & Oxley 1996). Young (2004) suggested fire-induced reproduction for tussocks in East African mountain grasslands. Similar responses by páramo tussock species have been observed by the authors anecdotally, and this would merit further study.

The height of tussocks increased steadily across the range of fire ages in the study, not just in the early years. This corresponds with observations on the fire responses of Argentinian grasses (Peláez et al. 2003). As tussocks mature, their bases rise above the surrounding ground, contributing 10 – 20 cm of additional height. But this does not explain most the height increase, which is dictated by leaf length. Since grass leaves grow constantly from their meristems near the leaf base (Duru & Ducrocq 2000), taller tussocks could be produced by leaves that lived longer as time since fire increased. As noted earlier, previous studies have shown reduced leaf longevity immediately after fire, supporting this possibility. Alternatively, leaf longevity might be similar throughout the years of post-fire recovery, but the leaves might grow more rapidly in later phases of the succession in response to local environmental factors, leading to taller plants. There is evidence from studies of other grasses that leaf length varies greatly according to environmental factors (Barre et al. 2015, Sugiyama & Gotoh 2010). Of course, both explanations could occur simultaneously. Much of the competitive advantage of tussock plants derive directly from this increase in height, so tussock grass growth deserves more attention, particularly with consideration of the potential impact of future climate change on páramo ecosystems.

The increase in tussock height through time is also significant because it produces fuel for the next fire (Laegaard 1992). Cabrera & Duivenvoorden (2020) found vegetation height was a principal predictor of páramo above-ground plant biomass, and negatively related to specific leaf area. Our results demonstrated a rapid build-up of the proportion of dead leaves by the end of the tussock building phase, with a later build-up of biomass subsequently. By 2 y after fire, more than 60% of the leaves within tussocks were dead, increasing to approximately 80% by 10 y —similar levels to those reported for the same species in an Ecuadorian páramo by Suárez and Medina (2001) and in a Colombian páramo by Hofstede et al. (1995), but higher than the 44% of less contiguous Festuca orthophylla tussocks in the Bolivian Altiplano (Fernandez Monteiro et al. 2011). Although the rapid inclusion of dead leaves in the first 2 y after fire contributes potential fuel to the next fire, it is the continued rise in tussock height that builds up much of the combustible material in later years. The presence of significant quantities of fuel not only increases the chances of fire spreading though the vegetation once it has started (Pels & Verweij 1992), it also increases the likelihood of a high-intensity fire, resulting in higher plant mortality and more damage to ecosystem services (Ramsay & Oxley 1996, Zomer & Ramsay 2020a). More frequent fires, with lower fuel loads, might be less damaging, and might even promote productivity (Hofstede et al. 1995) and plant diversity (Bremer et al. 2019, Keating 2007).

As the tussocks grow in height, light reaching the ground decreases rapidly, especially from 2–6 y after fire. By 8 y after fire, median light levels were less than 10% of that above the tussock canopies. This is similar to that reported in other studies: around 3% of the above-canopy light reached the base of the same species of tussock plant in a Colombian páramo seven years after a fire (Hofstede et al. 1995), and values of <10% light transmission at the base of mature *Festuca orthophylla* tussocks in the Bolivian Altiplano (Fernandez Monteiro et al. 2011).

Nevertheless, in our study, most sites included a few places with a more open canopy, where up to 60% of PAR was able to reach the ground. Thus, there are still some limited opportunities for shade-intolerant species to establish in even late-stage páramo grassland.

All of the measures of tussock development estimated in this study showed high variance. Tussock grasses are inherently variable in size and density, and so sufficient replication is needed to obtain representative statistics (Fernandez Monteiro et al. 2011, Ramsay & Oxley 2001). In addition, fires themselves are inherently variable. Differences in fire regime (particularly fire return frequency and fire intensity) result in spatial patchiness of plant mortality and recovery at both coarse and fine scales. The impacts of fire also depend on usually unknown, local weather conditions during the fire (such as wind speed, wind direction, and the number of dry days before the fire). Therefore, it is perhaps not surprising that the estimates in our study showed such high variance.

Although our results confirmed that páramo tussock grasses recover in predictable ways after burning, none of the trends were consistent enough to provide a reliably precise estimate of time since fire. The combination of spatial variability in the tussocks themselves and the impact of fire on vegetation means that the estimates of time since fire based on tussock grasses cannot be used confidently to determine recent fire history with precision. In some páramos in the northern Andes, giant rosette plants have been proposed as effective biological indicators of time since fire (Garcia-Meneses & Ramsay 2014, Ramsay 2014, Zomer & Ramsay 2018). Unfortunately, these plants are not present in all páramos, and in places where they are absent there are no other obvious candidates for time since fire indicators.

The absence of regular, cloud-free satellite imagery in many páramo areas makes it difficult to monitor fires remotely (Borrelli et al. 2015). Therefore, predicting and managing the impacts of climate change and fire suppression in the páramos on biodiversity and ecosystem services depend on good quality fire records taken locally. These registers should not only record the times fires occur, but also attempt to describe their spatial extents. In particular, the managers of protected areas with fire suppression practices should begin to collect dependable records of fires so that the effectiveness of fire management policies and their impact on biodiversity and ecosystem services can be better monitored. Such records would also facilitate more studies like the one presented here, enhancing our understanding of páramo ecology more generally. Recently introduced payment for ecosystem services programmes that promote fire exclusion in páramos provide another mechanism to generate research opportunities (Bremer et al. 2019).

Fires have been characteristic shapers of páramo grasslands since their appearance after the last glaciation and the coincidental arrival of people. Tussock grasses dominate these grasslands, and their responses to fire play a significant role in determining the responses of other plant and animal species. Interactions between species (such as facilitation and competition) are driven by space availability, microclimate and light regimes, all of which are mostly dictated by tussock grasses. In addition, the principal reason for farmers to set fires is linked to the productivity of these grasses. Understanding how tussock grasses respond to fires of different kinds, and the consequences for other organisms, are key concerns of páramo ecology and management. This topic is particularly relevant today because of better enforcement of local fire reduction policies, and potential changes linked to climate change.

# Literature cited

- Armenteras D, González TM, Vargas JO, Meza Elizalde MC, Oliveras I. 2020. Incendios en ecosistemas del norte de Suramérica: avances en la ecología del fuego tropical en Colombia, Ecuador y Perú. Caldasia 42(1): 16. https://doi.org/10.15446/caldasia.v42n1.77353
- Barre P, Turner L, Escobar-Gutiérrez A. 2015. Leaf length variation in perennial forage grasses. Agriculture 5(3): 682-696. https://doi.org/10.3390/agriculture5030682
- Bedoya Zuluaga JI. 2014. La auto-organización de comunidades vegetales de páramo luego de un disturbio por fuego: una herramienta para la restauración ecológica. Tesis, Maestría en Ecotecnología, Universidad Tecnológica de Pereira, Pereira, Colombia. http:// hdl.handle.net/11059/4335
- Borrelli P, Armenteras D, Panagos P, Modugno S, Schutt B. 2015. The implications of fire management in the Andean páramo: a preliminary assessment using satellite remote sensing. Remote Sensing 7(9): 11061-11082. https://doi.org/10.3390/rs70911061
- Bowman DMJS, Balch J, Artaxo P, Bond WJ, Cochrane MA, D'Antonio CM, DeFries R, Johnston FH, Keeley JE, Krawchuk MA, et al. 2011. The human dimension of fire regimes on Earth. Journal of Biogeography. 38(12):2223–2236. https://doi.org/10.1111/ j.1365-2699.2011.02595.x.
- Bremer LL, Farley KA, DeMaagd N, Suárez E, Cárate Tandalla D, Vasco Tapia S, Mena Vásconez P. 2019. Biodiversity outcomes of payment for ecosystem services: lessons from páramo grasslands. Biodiversity and Conservation 28(4):885–908. https://doi.org/10.1007/ s10531-019-01700-3.
- Bustos Insuasti AM. 2008. Propuesta metodológica para monitorear incendios de la vegetación en áreas protegidas aplicadas a la Reserva Ecológica El Ángel. Tesis para licenciatura, Pontificia Universidad Católica Del Ecuador, Quito.
- Buytaert W, Célleri R, De Bièvre B, Cisneros F, Wyseure G, Deckers J, Hofstede R. 2006. Human impact on the hydrology of the Andean páramos. Earth-Science Reviews 79(1):53–72. https://doi.org/10.1016/j.earscirev.2006.06.002.
- Cabrera M, Duivenvoorden JF. 2020. Drivers of aboveground biomass of high mountain vegetation in the Andes. Acta Oecologica 102: 103504. https://doi. org/10.1016/j.actao.2019.103504
- Camargo-García JC, Dossman MÁ, Rodríguez JA, Arias LM, Galvis-Quintero JH. 2012. Cambios en las propiedades del suelo, posteriores a un incendio en el Parque Nacional Natural de Los Nevados, Colombia. Acta Agronómica 61(2): 151-165.
- Cleef AM. 2008. Influencia humana en los páramos. In: J.P. Castañeda R. (Editor). Panorama y Perspectivas sobre la Gestión Ambiental de los Ecosistemas de Páramo: Memorias. Procuraduría Delegada para Asunto Ambientales y Agrarios, Bogotá. Pp. 26-33.
- Di Pasquale G., M. Marziano, S. Impagliazzo, C. Lubritto, A. De Natale & M.Y. Bader. 2008. The Holocene treeline in the northern Andes (Ecuador): First evidence from soil charcoal. Palaeogeography Palaeoclimatology Palaeoecology 259(1): 17–34. https://doi. org/10.1016/j.palaeo.2006.12.016

- Di Pasquale G, Marziano M, Impagliazzo S, Lubritto C, De Natale A, Bader MY. 2008. The Holocene treeline in the northern Andes (Ecuador): First evidence from soil charcoal. Palaeogeography, Palaeoclimatology, Palaeoecology. 259(1):17–34. https://doi.org/10.1016/j.palaeo.2006.12.016.
- Duru M, Ducrocq H. 2000. Growth and senescence of the successive grass leaves on a tiller. Ontogenic development and effect of temperature. Annals of Botany 85(5): 635-643. https://doi.org/10.1006/anbo.2000.1116
- Fernandez Monteiro JA, Hiltbrunner E, Korner C. 2011. Functional morphology and microclimate of Festuca orthophylla, the dominant tall tussock grass in the Andean Altiplano. Flora 206(4): 387-396. https://doi. org/10.1016/j.flora.2011.01.001
- Garcia-Meneses PM, Ramsay PM. 2014. Puya hamata demography as an indicator of recent fire history in the páramo of El Ángel and Volcán Chiles, Ecuador-Colombia. Caldasia 36(1): 53-69. https://doi.org/10.15446/caldasia.v36n1.43891
- Grubb PJ. 1977. The maintenance of species-richness in plant communities: the importance of the regeneration niche. Biological Reviews 52 107–145. https://doi. org/10.1111/j.1469-185X.1977.tb01347.x
- Hofstede RGM. 1995. The effects of grazing and burning on soil and plant nutrient concentrations in Colombian páramo grasslands. Plant and Soil 173 111–132. https:// doi.org/10.1007/BF00155524
- Hofstede RGM, Calles J, López V, Polanco R, Torres F, Ulloa J, Vásquez A, Cerra M. 2014. Los Páramos Andinos ¿Qué sabemos? Estado de conocimiento sobre el impacto del cambio climático en el ecosistema páramo. IUCN, Quito.
- Hofstede RGM, Chilito EJ, Sandovál EM. 1995. Vegetative structure, microclimate, and leaf growth of a páramo tussock grass species, in undisturbed, burned and grazed conditions. Vegetatio 119 53–65. https://doi. org/10.1007/BF00047370
- Hofstede RGM, Segarra P, Mena Vásconez P. 2003. Los Páramos del Mundo. Proyecto Atlas Mundial de los Páramos, Global Peatland Initiative/NC-IUCN/EcoCiencia, Quito.
- Horn SP, Kappelle M. 2009. Fire in the páramo ecosystems of Central and South America. In: Cochrane MA (Editor). Tropical Fire Ecology: climate change, land use, and ecosystem dynamics. Praxis, Chichester, UK. Pp. 505-539.
- Keating PL. 2007. Fire ecology and conservation in the high tropical Andes: observations from northern Ecuador. Journal of Latin American Geography 6(1): 43. https://doi.org/10.1353/lag.2007.0003
- Laegaard S. 1992. Influence of fire in the grass páramo vegetation of Ecuador. In: H. Balslev and J.L. Luteyn (Editors). Páramo: An Andean Ecosystem under Human Influence. Academic Press, London. Pp. 151–170.
- Legendre P. 2018. lmodel2: Model II Regression. R package version 1.7-3.
- Luteyn JL. 1999. Páramos: a checklist of plant diversity, geographical distribution and botanical literature. The New York Botanic Garden, New York.
- Mena P, Medina G, Hofstede RGM. 2001. Los páramos del Ecuador: Particularidades, Problemas y Perspectivas. Abya Yaya/Proyecto Páramo, Quito.

- Morgan JW, Lunt ID. 1999. Effects of time-since-fire on the tussock dynamics of a dominant grass (Themeda triandra) in a temperate Australian grassland. Biological Conservation 88(3): 379–386. https://doi. org/10.1016/S0006-3207(98)00112-8
- Oliveras I, Eynden M van der, Malhi Y, Cahuana N, Menor C, Zamora F, Haugaasen T. 2014. Grass allometry and estimation of above-ground biomass in tropical alpine tussock grasslands. Austral Ecology 39(4):408–415. https://doi.org/10.1111/aec.12098.
- Peláez DV, Bóo RM, Elia OR, Mayor MD. 2003. Effect of fire on growth of three perennial grasses from central semi-arid Argentina. Journal of Arid Environments 55(4): 657-673. https://doi.org/10.1016/S0140-1963(02)00287-2
- Pels B, Verweij PA. 1992. Burning and grazing in a bunchgrass páramo ecosystem: vegetation dynamics described by a transition model. In: H. Balslev and J.L. Luteyn (Editors). Páramo: An Andean Ecosystem under Human Influence. London, Academic Press. Pp. 243–263.
- Poulenard J, Podwojewski P, Janeau JL, Collinet J. 2001. Runoff and soil erosion under rainfall simulation of andisols from the Ecuadorian páramo: effect of tillage and burning. Catena 45(3): 185–207. https://doi. org/10.1016/S0341-8162(01)00148-5
- Premauer J, Vargas Ríos O. 2004. Patrones de diversidad en vegetación pastoreada y quemada en un páramo húmedo (Parque Natural Chingaza, Colombia). Ecotropicos 17(1-2): 52-66. http://www.saber.ula.ve/handle/123456789/25574
- R Core Team. 2018. R: A language and environment for statistical computing. R Foundation for Statistical Computing, Vienna.
- Ramsay PM. 1999. Landscape mosaics in the High Andes: the role of fire in paramo communities. In: P. Kovár (Editor). Nature and Culture in Landscape Ecology: Experiences for the 3rd Millennium The Karolinum Press, Prague. Pp. 192–199.
- Ramsay PM. 2001a. Páramo vegetation recovery in the first two years after a fire on Volcán Chiles, Ecuador. In: P.M. Ramsay (Editor). The Ecology of Volcán Chiles: highaltitude ecosystems on the Ecuador-Colombia border. Pebble & Shell, Plymouth. Pp. 65–73.
- Ramsay PM. 2001b. The zonal páramo vegetation of Volcán Chiles. In: P.M. Ramsay (Editor). The Ecology of Volcán Chiles: high-altitude ecosystems on the Ecuador-Colombia border. Pebble & Shell, Plymouth. Pp. 27–38.
- Ramsay PM. 2014. Giant rosette plant morphology as an indicator of recent fire history in Andean paramo grasslands. Ecological Indicators 45:37-44. https:// doi.org/10.1016/j.ecolind.2014.03.003
- Ramsay PM, Oxley ERB. 1996. Fire temperatures and postfire plant community dynamics in Ecuadorian grass paramo. Vegetatio 124(2): 129–144. https://doi. org/10.1007/BF00045489
- Ramsay PM, Oxley ERB. 2001. An assessment of aboveground net primary productivity in Andean grasslands of central Ecuador. Mountain Research and Development 21(2): 161–167.
- Rangel Ch JO. 2000. Colombia. Diversidad Biótica III. La región de vida paramuna. Universidad Nacional de Colombia, Bogotá.

- Rivadeneira G, Ramsay PM, Montúfar R. 2020. Fire regimes and pollinator behaviour explain the genetic structure of Puya hamata (Bromeliaceae) rosette plants. Alpine Botany 130(1): 13-23. https://doi.org/10.1007/ s00035-020-00234-7
- Rodríguez-Beltrán W, Vargas-Ríos O. 2002. Estrategias de regeneración postquema en áreas de vegetación altoandino tipo matorral. Perez-Arbelaezia 13 9–32.
- Schneider CA, Rasband WS, Eliceiri KW. 2012. NIH Image to ImageJ: 25 years of image analysis. Nature Methods 9(7): 671-675. https://doi.org/10.1038/nmeth.2089
- Sklenář P, Ramsay PM. 2001. Diversity of zonal páramo plant communities in Ecuador. Diversity and Distributions 7(3): 113–124. https://doi.org/10.1046/j.1472-4642.2001.00101.x
- Smith AP, Young TP. 1987. Tropical Alpine Plant Ecology. Annual Review of Ecology and Systematics. 18(1):137–158. https://doi.org/10.1146/annurev. es.18.110187.001033.
- Stewart KEJ, Bourn NAD, Thomas JA. 2001. An evaluation of three quick methods commonly used to assess sward height in ecology. Journal of Applied Ecology 38(5): 1148-1154. https://doi.org/10.1046/j.1365-2664.2001.00658.x
- Suárez E, Medina G. 2001. Vegetation structure and soil properties in Ecuadorian paramo grasslands with different histories of burning and grazing. Arctic, Antarctic, and Alpine Research 33(2): 158–164. https://doi.org/10. 1080/15230430.2001.12003418
- Sugiyama S-i, Gotoh M. 2010. How meristem plasticity in response to soil nutrients and light affects plant growth in four Festuca grass species. New Phytologist 185(3): 747-758. https://doi.org/10.1111/j.1469-8137.2009.03090.x
- Valdospinos Navas CM. 2008. Aplicación del modelo de mapeo del peligro de incendio forestal usando Sistemas de Información Geográfica para evaluar el peligro de incendios de la vegetación en el páramo . Estudio de caso: Reserva Ecológica El Ángel. Ingeniería. Pontificia Universidad Católica del Ecuador, Quito.
- Vargas-Ríos O. 1997. Un modelo de sucesión-regeneración de los páramos después de quemas. Caldasia 19(1-2): 331–345.
- Vargas Ríos O, Premauer J, de los Ángeles Cárdenas C. 2002. Efecto del pastoreo sobre la estructura de la vegetación en un páramo húmedo de Colombia. Ecotropicos 15(1): 35- 50. http://www.saber.ula.ve/handle/123456789/25543
- Velásquez-Romo MX. 2000. Assessment of vegetation recovery patterns along a post-fire chronosequence in the páramo of Antisana, Ecuador, State University of New York, College of Environmental Science and Forestry.
- Villota A, León-Yánez S, Behling H. 2014. Mid- and late Holocene vegetation and environmental dynamics in the Llanganates National Park, Anteojos Valley, central Ecuadorian Andes. Palynology 1-12. https://doi.org/ 10.1080/01916122.2014.977404
- White S. 2013. Grass paramo as hunter-gatherer landscape. Holocene 23(6): 898-915. https://doi. org/10.1177/0959683612471987
- Young TP. 2004. Fire-induced reproduction of Festuca pilgeri in the subalpine zone of Mount Kenya. African Journal of Ecology 42(3): 235–236. https://doi.org/10.1111/ j.1365-2028.2004.00514.x

- Zomer MA, Ramsay PM. 2018. Espeletia giant rosette plants are reliable biological indicators of time since fire in Andean grasslands. Plant Ecology 219(1): 79-88. https://doi.org/10.1007/s11258-017-0779-x
- Zomer MA, Ramsay PM. 2020a. The impact of fire intensity on plant growth forms in high- altitude Andean grassland. bioRxiv 2020.04.25.061051. https://doi. org/10.1101/2020.04.25.061051
- Zomer MA, Ramsay PM. 2020b. Post-fire changes in plant growth form composition in Andean páramo grassland. bioRxiv 2020.04.25.061036. https://doi. org/10.1101/2020.04.25.061036

### Agradecimientos / Acknowledgments:

The authors would like to thank Eduardo Torres, Alejandro Marchán, Maya Zomer, Anna Masters, Cheryl McAndrew, Juan Yépez and Pablo Paspuel for their help in the field.

### Conflicto de intereses / Competing interests:

The authors declare no conflict of interest.

#### Rol de los autores / Authors Roles:

PM G-S: investigation, formal analysis, methodology, visualization, writing – original draft, writing – review & editing. PMR: conceptualization, methodology, supervision, visualization, writing – review & editing.

### Fuentes de financiamiento / Funding:

This work was partly funded by the Universidad Politécnica Salesiana.

### Aspectos éticos / legales; Ethics / legals:

The Ecuadorian Ministry of Environment issued a permit for this study (MAE-DPAC-UPN-BD-1C- FLO-2015-004). There are no ethical or legals aspects to declare.